### ORDINANCE NO. BL2020-487

An ordinance to amend Title 17 of the Metropolitan Code of Laws, the Zoning Ordinance of The Metropolitan Government of Nashville and Davidson County, by changing from R15 to SP zoning for property located at 7335 Old Charlotte Pike, approximately 800 feet east of Old Hickory Boulevard (2.21 acres), to permit 28 multi-family residential units, all of which is described herein (Proposal No. 2020SP-023-001).

## NOW, THEREFORE, BE IT ENACTED BY THE COUNCIL OF THE METROPOLITAN GOVERNMENT OF NASHVILLE AND DAVIDSON COUNTY:

Section 1. That Title 17 of the Code of Laws of The Metropolitan Government of Nashville and Davidson County, is hereby amended by changing the Official Zoning Map for Metropolitan Nashville and Davidson County, which is made a part of Title 17 by reference, as follows:

By changing from R15 to SP zoning for property located at 7335 Old Charlotte Pike, approximately 800 feet east of Old Hickory Boulevard (2.21 acres), to permit 28 multi-family residential units, being Property Parcel No. 136 as designated on Map 114-00 of the Official Property Identification Maps of The Metropolitan Government of Nashville and Davidson County, all of which is described by lines, words and figures on the plan that was duly considered by the Metropolitan Planning Commission, and which is on file with the Metropolitan Planning Department and Metropolitan Clerk's Department and made a part of this ordinance as though copied herein.

Section 2. Be it further enacted, that the Metropolitan Clerk is hereby authorized and directed, upon the enactment and approval of this ordinance, to cause the change to be made on Map 114 of said Official Zoning Map for Metropolitan Nashville and Davidson County, as set out in Section 1 of this ordinance, and to make notation thereon of reference to the date of passage and approval of this amendatory ordinance.

Section 3. Be it further enacted, that the uses of this SP shall be limited to a maximum of 28 residential multi-family units. Short term rental properties – owner occupied and short term rental properties- not owner occupied shall be prohibited.

Section 4. Be it further enacted, that the following conditions shall be completed, bonded or satisfied as specifically required:

- 1. All internal sidewalks shall be dimensioned to a minimum width of 5 feet.
- 2. The Preliminary SP plan is the site plan and associated documents. If applicable, remove all notes and references that indicate that the site plan is illustrative, conceptual, etc.

- 3. The final site plan shall label all internal driveways as "Private Driveways". A note shall be added to the final site plan that the driveways shall be maintained by the Homeowner's Association.
- 4. The requirements of the Metro Fire Marshal's Office for emergency vehicle access and adequate water supply for fire protection must be met prior to the issuance of any building permits.

Section 5. Be it further enacted, a corrected copy of the preliminary SP plan incorporating the conditions of approval by Metro Council shall be provided to the Planning Department prior to or with final site plan application.

Section 6. Be it further enacted, minor modifications to the preliminary SP plan may be approved by the Planning Commission or its designee based upon final architectural, engineering or site design and actual site conditions. All modifications shall be consistent with the principles and further the objectives of the approved plan. Modifications shall not be permitted, except through an ordinance approved by Metro Council that increase the permitted density or floor area, add uses not otherwise permitted, eliminate specific conditions or requirements contained in the plan as adopted through this enacting ordinance, or add vehicular access points not currently present or approved.

Section 7. Be it further enacted, if a development standard, not including permitted uses, is absent from the SP plan and/or Council approval, the property shall be subject to the standards, regulations and requirements of the RM-15 zoning district as of the date of the applicable request or application. Uses are limited as described in the Council ordinance.

Section 8. Be it further enacted, that this ordinance take effect immediately after its passage and such change be published in a newspaper of general circulation, the welfare of The Metropolitan Government of Nashville and Davidson County requiring it.

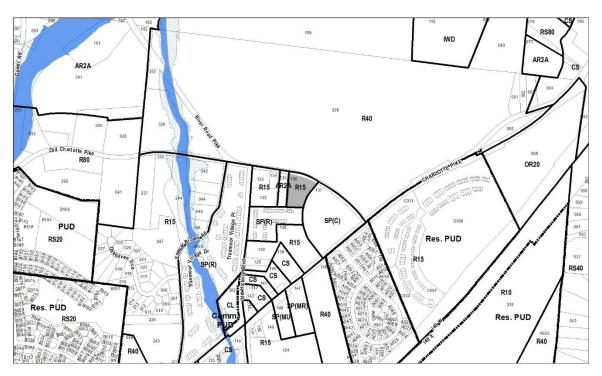
INTRODUCED BY:

Councilmember Gloria Hausser

Gloria / Hausser

2020SP-023-001 7335 OLD CHARLOTTE PIKE Map 114, Parcel(s) 136 Subarea 06, Bellevue District 22 (Hausser) Application fee paid by: 730 Blvd West

A request to rezone from R15 to SP zoning for property located at 7335 Old Charlotte Pike, approximately 800 feet east of Old Hickory Boulevard (2.21 acres), to permit 28 multi-family residential units, requested by Dale and Associates, applicant; Debbie and Phillip Denning, owners.



# Preliminary SP for 7335 Old Charlotte

# Map 114 Parcel 136 Nashville, Davidson, Tennessee Case No. 2020SP-023-001

Council District 22- Gloria Hausser

Floodnote

Dated 4/5/2017.

Benchmark

#### Standard SP Notes

- 1. The purpose of this SP is to receive preliminary approval to permit the development of a 28 unit multi-family development as shown.
- 2. Any excavation, fill or disturbance of the existing ground elevation must be done in accordance with Storm Water Management Ordinance No. 78-840 & Approved by the Metropolitan Department of Water Services.
- 3. This property does not lie within a flood hazard area as identified by FEMA ON MAP 47037C0331H", Dated: April 5, 2017.
- 4. All public sidewalks are to be constructed in conformance with metro public works sidewalk design standards.
- 5. Wheel chair accessible curb ramps, complying with applicable metro public works standards, shall be constructed at street crossings.
- 6. The required fire flow shall be determined by the metropolitan fire marshal's office, prior to the issuance of a building permit.
- 7. Size driveway culverts per the design criteria set forth by the Metro Stormwater Manual (minimum driveway culvert in Metro right of way is 15" CMP).
- 8. Metro Water Services shall be provided sufficient & unencumbered ingress & egress at all times in order to maintain, repair, replace & inspect any stormwater facilities within the property.
- 9. Individual water and/or sanitary sewer service lines are required for each unit.
- 10. Solid waste pickup to be provided by dumpster to be stored on the concrete pad as shown herein
- 11. The development of this project shall comply with the requirements of the Adopted Tree Ordinance 2008-328 (Metro Code Chapter 17.24, Article II, Tree Protection and Replacement; and Chapter 17.40, Article X, Tree Protection and Replacement Procedures).
- 12. Minor modifications to the preliminary SP plan may be approved by the Planning Commission or its designee based upon final architectural, engineering or site design and actual site conditions. All modifications shall be consistent with the principles and further the objectives of the approved plan. Modifications shall not be permitted, except through an ordinance approved by Metro Council that increase the permitted density or floor area, add uses not otherwise permitted, eliminate specific conditions or requirements contained in the plan as adopted through this enacting ordinance, or add vehicular access points not currently present or approved.
- 13. For any development standards, regulations and requirements not specifically shown on the SP plan and/or included as a condition of commission or council approval, the property shall be subject to the standards, regulations and requirements of the RM15 zoning district as of the date of the applicable request or application.
- 14. The final site plan shall depict required public sidewalks, any required grass strip or frontage zone and the location of all existing and proposed vertical obstructions within the required sidewalk and grass strip or frontage zone. Prior to issuance of use and occupancy permits, existing vertical obstructions shall be located outside of the required sidewalks. Vertical obstructions are only permitted within the required grass strip or
- 15. Drawing is for illustration purposes to indicate the basic premise of the development, as it pertains to Stormwater approval / comments only. The final lot count and details of the plan shall be governed by the appropriate stormwater regulations at the time

#### **Erosion Control and Grading Notes**

- 1. Expose as small an area of soil as possible on the site for no more than 15 days. Keep dust within tolerable limits by sprinkling or other acceptable means.
- 2. All cut/fill areas to have a minimum of 6" of topsoil cover. Areas dressed with topsoil shall receive 12 lbs. per 1000 sq. ft. of 10-10-10 fertilizer (unless otherwise specified in written specifications), 5 lbs. or more of Kentucky 31 fescue seed per 1000 sq. ft., and a straw mulch cover of 70%-80% coverage (approximately 125 lbs. per 1000 sq. ft.), unless otherwise noted within written specifications.
- 3. Erosion control barrier is called out on plans and is to comply with the Metropolitan stormwater management manual, volume four, section TCP-14.
- 4. Disturbed areas are to be graded to drain as indicated in the plan to sediment barriers during and upon the completion of construction.
- 5. The contractor shall be responsible for the verification and the location of any existing utilities. It shall be the responsibility of the contractor to avoid damage to all existing utilities during construction. If damage does occur to any such installation, full repair will be accomplished as per the current specification governing such work.
- 6. Any access routes to the site shall be based with crushed stone, ASTM #1 stone, 100' long and at least 6" thick.
- 7. The placing and spreading of any fill material is to be started at the lowest point and brought up in horizontal layers of 8" thickness (or as directed by the soils investigative report). Said fill material is to be free of sod, roots, frozen soils, or any other decomposable material. Said fill is to be compacted to a minimum of 95% standard proctor, or as otherwise specified by the soils report or written specifications.
- 8. The contractor shall notify the Metro Davidson County department of Public Works construction compliance division, three days prior to beginning the work.
- 9. The contractor shall locate and stake the layout of the site in the field for inspection by the engineer. The contractor shall check the grades and final dimensions on the ground, and report any discrepancies to the engineer immediately for a decision.
- 10. Surplus excavation of topsoil shall be placed on the site as approved by the owner for the purpose of future landscape use.
- 11. The contractor shall furnish and install all necessary temporary works for the protection of the public and employees, including warning signs and lights.
- 12. The contractor shall be responsible for any damage done to the premises or adjacent premises or injuries to the public during the construction caused by himself, his sub-contractors, or the carelessness of any of his employees.
- 13. All work is to be completed with compliance to the rules and regulations set forth by Metro Water Services. The contractor shall give all necessary notice, obtain all permits, and pay fees required for the completion of his portion of the work. He shall also comply with all city, county and state laws and ordinance or regulations relating to portions of work which he is to perform.
- 14. All erosion control measures shall remain in place until site is stabilized & construction is
- 15. Contractor to provide an area for concrete wash down and equipment fueling in accordance with metro CP-10 and CP-13, respectively. Contractor to coordinate exact location with NPDES department during the pre-construction meeting. Grading permittee to include bmp's designed to control site wastes such as discarded building materials, chemicals, litter and sanitary wastes that may cause adverse impacts to water quality. The location of and/or notes referring to said bmp's shall be shown on the EPSC plan.
- 16. Perimeter measures shall be installed prior to any grading for sediment traps / basins.

#### Public Works Notes

- 1. All work within the public right of way requires an excavation permit from the department
- Proof-rolling of all street subgrades is required in the presence of the public works inspector. Inspection of the binder course is required prior to final paving in the presence of the public works inspector. These requests are to be made 24 hours in advance.
- Stop signs are to be 30 inch by 30 inch.
- 4. Street signs to have six inch white letters on a nine inch green aluminum blade, high
- 5. All pavement marking are to be thermoplastic.

#### Water and Sewer Notes:

- 1. All water and sewer construction shall be in accordance with specifications and standard details of the Harpeth Valley Utility District.
- 2. The developer is responsible for reimbursing the Harpeth Valley Utility District the cost of
- 3. The contractor is to provide and maintain the construction identification sign for private development approved
- 4. All connections to existing manholes shall be by coring and resilient connector method. Reduced pressure backflow prevention devices (RPBP) or dual check valve will be required on all test and fill lines (jumper) needed for water main construction and must be
- approved by the Harpeth Valley Utility District. 6. All water meters shall be a minimum of 18" below finished grade
- 7. Pressure regulating devices will be required on the customer side of the meter.
- 8. After completion of the sanitary sewer, Harpeth Valley Utility District will televise the lines prior to final acceptance. The videotaping must be coordinated with the Harpeth Valley Utility District inspection section. All costs will be borne by the developer.
- 9. Upon completion of construction of water and/or sewer, the engineer shall provide the Harpeth Valley Utility District with a complete set of as-built plans as per Harpeth Valley Utility District specifications.

#### Architectural Notes

Building elevations for all street facades shall be provided with the final site plan. The following standards shall be met:

- A. Building facades fronting a street and courtyard shall provide a minimum of one principal entrance (doorway) and a minimum of 15% glazing.
- B. Windows shall be vertically oriented at a ration of 1.5:1 or greater.
- C. EIFS, vinyl siding, and untreated wood shall be prohibited
- D. A raised foundation of 18"-36" is required for all residential structures.
- E. Porches shall provide a minimum of six feet of depth.

#### Landscape Notes

- 1. The landscape contractor shall coordinate all construction with the appropriate utility company and shall be responsible for and damage to utilities. the landscape contractor shall verify the exact location of all utilities and take precautions to prevent damage to the
- All planting and mulch beds shall be sprayed with round-up (contractor's option) prior to
- 3. Plant materials and stumps indicated for removal shall be removed and disposed off-site by the contractor. Backfill holes with topsoil free of roots and rocks.
- 4. The landscape contractor shall be responsible for the fine grading of all planting areas.
- 5. All planting areas shall be fertilized with 12#/1000 s.f. of 10-10-10 fertilizer.
- 6. All planting beds shall have a minimum of 3" depth of shredded hardwood bark mulch. 7. The landscape contractor shall verify all material quantities. In the event of a discrepancy, the quantities shown on the plan will take precedence.
- The landscape contractor shall provide the owner with written instructions on the proper care of all specified plant materials prior to final payment. Existing trees to remain shall be protected from construction damage. Selectively prune
- 10. All disturbed areas shall be planted with turf as indicated on the materials schedule. 11. All deciduous trees, existing and proposed shall be pruned to provide 4' minimum clear
- trunk unless otherwise noted. 12. The landscape contractor shall provide a one year warranty on all plant materials and
- replace any dead or dying material within that time period. 13. No plant materials should be substituted without authorization by Dale & Associates. Plant sizes shown are minimums required by the local municipality and materials shown
- 14. All wire baskets shall be completely removed and disposed of, burlap should be removed or punctured in at least 5 places. Remove all twine from burlapped materials.

have been selected specifically for this project.

- 15. Guying is not allowed unless required by municipality or site conditions. The landscape contractor shall remove wires after a one year period.
- 16. No canopy tree shall be located within 15' of an overhead utility. No tree shall be located within a public utility easement. Locating plant materials within a drainage easement is acceptable, but only if installed as not to disturb existing drainage flow. In such instances, the materials shall be located no closer than 5' from the centerline of drainage.
- 17. Lighting plan to be coordinated with proposed planting plan. no light poles to be located in tree islands. See lighting plan for proposed light locations.

#### **Property Information** Owner Map 114 Parcel 136 Denning, Debbie and Phillip 7335 Old Charlotte Pike 8080 Old Charlotte Pike Nashville, TN 37209 Nashville, TN 37209 Zoned: SP Phone: Total Site Area - 2.21 ac. Email:

Developer VT Enterprises, LLC Victor Bishara

Development Summary

2013 Galebraith Dr. Nashville, TN 37215 Phone: 615.901.7038 Email: vbishara@aol.com

Civil Engineer and Surveyor Dale & Associates (Adam Seger, PE) 516 Heather Place Nashville, Tennessee 37204 Phone: 615.297.5166

1214 Church Street Nashville, Tennessee 37246 Phone: 615.747.6807 Gas Service Nashville Gas (Piedmont)

Nashville Electric Service (NES)

Electric Service

Phone: 615.734.0734 This Property does Not Lie Within a Flood Hazard Area as Depicted on Water and Sewer Service the Current Flood Insurance Rate Harpeth Balley Utility District Maps (FIRM) Number 47037C0331H PO Box 210319 Nashville, TN 37221

> Phone: 615.352.7076 Telephone Service

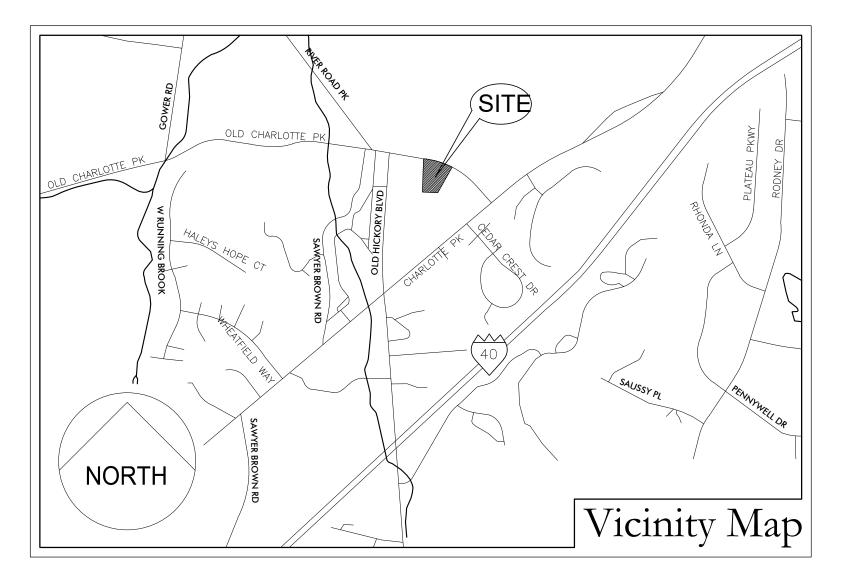
Phone: 866.620.6000

Utility Location Tennessee One-Call Phone: 800.351.1111

# SHEET SCHEDULE

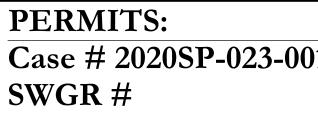
C0.0	Project Notes and Standards
C1.0	Existing Conditions

Layout and Utility
Grading and Drainage



#### SPECIFIC PLAN DEVELOPMENT SUMMARY This SP allows for the following: 28 Unit Multi-Family Development Project Area 2.21 Acres Surrounding Zoning: AR2A, SP Property zoning: SP Not Applicable Minimum lot size Number of Residential Units/Density 28 total units / 12.7 units per acre 0.70 max 0.70 max Street Setbacks 40' measured from R.O.W. Uncovered stoops may encroach up to 6' 10' min. Perimeter, 6' between buildings Rear yard 20' from Property line 35 feet in 3 stories (measured to roofline) Height standards Parking and Access Ramp Location and Number (1) - Old Charlotte Pike Distance to nearest existing ramp (Min. 30') 300' West (private drive) Distance to intersection 875' east to Charlotte Pike Required Parking Per Zoning Code Provided Parking 64 surface stalls





**D&A Project #18227** 7335 Old Charlotte

