ORDINANCE NO. BL2020 - 195

An ordinance to amend Title 17 of the Metropolitan Code of Laws, the Zoning Ordinance of The Metropolitan Government of Nashville and Davidson County, by changing from R6 to SP zoning on property located at 4306 Goins Road, at the northwest corner of Goins Road and Taylor Road (6.06 acres), to permit 121 multi-family residential units, all of which is described herein (Proposal No. 2018SP-023-001).

NOW, THEREFORE, BE IT ENACTED BY THE COUNCIL OF THE METROPOLITAN GOVERNMENT OF NASHVILLE AND DAVIDSON COUNTY:

Section 1. That Title 17 of the Code of Laws of The Metropolitan Government of Nashville and Davidson County, is hereby amended by changing the Official Zoning Map for Metropolitan Nashville and Davidson County, which is made a part of Title 17 by reference, as follows:

By changing from R6 to SP-MR zoning on property located at 4306 Goins Road, at the northwest corner of Goins Road and Taylor Road (6.06 acres), to permit 121 multi-family residential units, being Property Parcel No. 146 as designated on Map 147-07 of the Official Property Identification Maps of The Metropolitan Government of Nashville and Davidson County, all of which is described by lines, words and figures on the plan that was duly considered by the Metropolitan Planning Commission, and which is on file with the Metropolitan Planning Department and Metropolitan Clerk's Department and made a part of this ordinance as though copied herein.

Section 2. Be it further enacted, that the Metropolitan Clerk is hereby authorized and directed, upon the enactment and approval of this ordinance, to cause the change to be made on Map 147 of said Official Zoning Map for Metropolitan Nashville and Davidson County, as set out in Section 1 of this ordinance, and to make notation thereon of reference to the date of passage and approval of this amendatory ordinance.

Section 3. Be it further enacted, that the uses of this SP shall be limited to a maximum of 121 multi-family residential units. Short Term Rental Property (STRP) owner-occupied and not owner-occupied shall be prohibited.

Section 4. Be it further enacted, that the following conditions shall be completed, bonded or satisfied as specifically required:

- 1. No individual access to Goins Road or Taylor Road shall be permitted.
- 2. A landscape plan with planting details shall be included with the final site plan.
- 3. With the submittal of the final site plan, provide architectural elevations complying with all architectural standards outlined on the Preliminary SP for review and approval.
- 4. Comply with all conditions and requirements of Metro reviewing agencies.

- 5. The final site plan shall depict the required public sidewalks, any required grass strip or frontage zone and the location of all existing and proposed vertical obstructions within the required sidewalk and grass strip or frontage zone. Prior to the issuance of use and occupancy permits, existing vertical obstructions shall be relocated outside of the required sidewalk. Vertical obstructions are only permitted within the required grass strip or frontage zone.
- 6. The Preliminary SP plan is the site plan and associated documents. If applicable, remove all notes and references that indicate that the site plan is illustrative, conceptual, etc.
- 7. The final site plan shall label all internal driveways as "Private Driveways". A note shall be added to the final site plan that the driveways shall be maintained by the Homeowner's Association.
- 8. The requirements of the Metro Fire Marshal's Office for emergency vehicle access and adequate water supply for fire protection must be met prior to the issuance of any building permits.

Section 5. Be it further enacted, a corrected copy of the preliminary SP plan incorporating the conditions of approval by Metro Council shall be provided to the Planning Department prior to or with final site plan application.

Section 6. Be it further enacted, minor modifications to the preliminary SP plan may be approved by the Planning Commission or its designee based upon final architectural, engineering or site design and actual site conditions. All modifications shall be consistent with the principles and further the objectives of the approved plan. Modifications shall not be permitted, except through an ordinance approved by Metro Council that increase the permitted density or floor area, add uses not otherwise permitted, eliminate specific conditions or requirements contained in the plan as adopted through this enacting ordinance, or add vehicular access points not currently present or approved.

Section 7. Be it further enacted, if a development standard, not including permitted uses, is absent from the SP plan and/or Council approval, the property shall be subject to the standards, regulations and requirements of the RM20-A zoning district as of the date of the applicable request or application. Uses are limited as described in the Council ordinance.

Section 8. Be it further enacted, that this ordinance take effect immediately after its passage and such change be published in a newspaper of general circulation, the welfare of The Metropolitan Government of Nashville and Davidson County requiring it.

Approved with conditions, and disapproved without all conditions.	INTRODUCED BY:
	Councilmember Sandra Sepulveda
APPROVED ON (U_1000 BY THE METROPOLITAN PLANNING COMMISSION.	•

Electronic Signature Page

(Attach to Legislation Pursuant to Rule 8 of the Council Rules of Procedure)

for full

Sandra Sepulveda

Council Member, District 30

2018SP-023-001
MAXWELL STATION
Map 147-07, Parcel(s) 146
Subarea 12, Southeast
District 30 (Sepulveda)
Application fee paid by: Insight Property Solutions, LLC

A request to rezone from R6 to SP zoning on property located at 4306 Goins Road, at the northwest corner of Goins Road and Taylor Road (6.06 acres), to permit 121 multi-family residential units, requested by Clint Elliott Survey,

Council District: 30

Councilmember: Sandra Sepulveda

Parcel ID:

14707014600

Owner: Insight Property Solutions, LLC

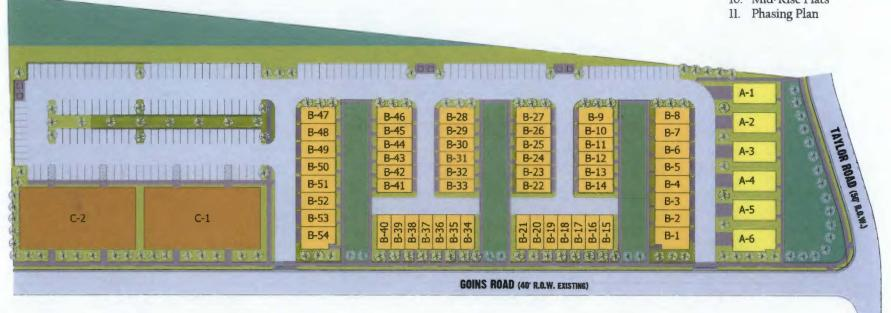
1711 Hayes Street Nashville, TN 37203 c/o Clint T. Elliott, RLS

615-490-3236



Contents

- Cover
- 2. Introduction
- 3. Location & Site Description
- 4. Topography & Drainage
- 5. General Plan Consistency
- 6. Master Plan
- 7. Vehicular Circulation Plan
- 8. House Court
- 9. Low-Rise Townhouses
- 10. Mid-Rise Flats





1711 Hayes Street Nashville, TN 37203 clintelliottsurvey.com (615) 490-3236 PLAN SUBMITTAL DATE: 11-30-17 REV.: 02-13-19 REV.: 10-30-19 REV.: 12-23-19 REV.: 01-06-20 SPECIFIC PLAN # 2018SP-023-001



Purpose & Intent

This submittal is an application for preliminary approval to apply a Specific Plan District to 6.06 Acres located along Goins & Taylor Road within the Southeast Community Plan Area.



Figure SE-2: The Transect

It is the intent of this plan to institute, through written text, exhibits, plans & standards, a traditional neighborhood development that integrates and arranges land uses, buildings, structures, utilities, access, parking & streets collectively, in a manner that avoids monotony, promotes variety, and yields a context-sensitive development. This Specific Plan District has been designed to...

- Create a diverse residential community with detached houses, attached townhouse & mid-rise flats to accommodate a wide range of occupants;
- Include a system of dedicated open spaces in the form of courtyards, greens & natural open space;
- Establish a system of fully connected vehicle & pedestrian circulation with a network of private streets & walkways;
- Preserve the natural terrain, drainage & vegetation of the existing site to the greatest practical extent; and
- Implement the overall vision of the Community Character & General Plan.

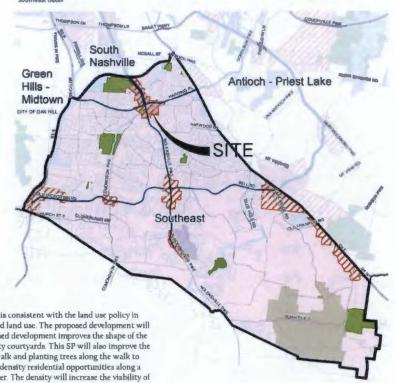
Land Use Policy Consistency

The site is designated Suburban Neighborhood Evolving (T3-NE) according to the Southeast Nashville Community Plan. The proposed SP is consistent with the land use policy in that it enhances the neighborhood character in terms of building form and land use. The proposed development will increase the variety of housing available in the neighborhood. The proposed development improves the shape of the public realm by placing buildings closer and orienting them to community courtyards. This SP will also improve the walking environment along its portion of Goins Rd by adding new sidewalk and planting trees along the walk to enhance the pedestrian experience. The SP further provides some higher density residential opportunities along a major Arterial Boulevard directly adjacent to an Urban Community Center. The density will increase the viability of both of those community assets without creating a burden to the surrounding community. Permitted Uses:

Uses permitted in this development shall be limited to 121 Residential Multi-Family Units.

Site Description

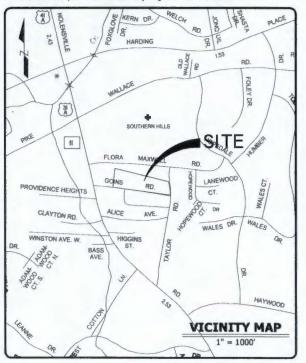
There is an existing house and out buildings located on the west portion of the property, the remainder of the site is vacant.





Location

This site is located southeast of the intersection of Harding Place & Nolensville Road. This proposed development is bounded on the east by Taylor Road, on the south by Goins Road, on west by Sun Trust Bank (fronting Nolensville Road) and on the north by duplex zoned R6 residences.





1711 Hayes Street Nashville, TN 37203 clintelliottsurvey.com

Location & Site Description

SP SHEET NO







FIGURE 1 FIELD HYDROLOGIC DETERMINATION RESULTS

MAY 22, 2017

CLINT BLLIOTT SURVEYING



Drainage

Much of the land is vegetative. The parcel slopes toward the rear (north) property line where runoff collects in a drainage that has been determined to be a 'wet weather conveyance'. Hydrologic Determination was submitted to Metro Water Services on 5-25-17 and to TDEC on 1-19-18.

Topography

The parcel slopes 5 to 12% northwesterly toward the drain in the rear. The watershead is approximately 35 acres draining toward this site. The Study Area soils are the Talbott-Urban Land Complex. The Talbott series consists of a moderately deep, gently sloping to sloping, well drained soils on uplands. These soils formed in residuum of limestone in the inner part of the Nashville Basin.



1711 Hayes Street

Topography & Drainage

Transect	Policy	House	Detached Accessory Unit Plex House		House Court	Low-Rise		Low-Rise Mixed Use	Low-Rise Commercial		Mid-Rise Mixed Use
T3	T3 NM				1	1/				1	
	T3 NE				W	W				W	
	T3 NC										
	T3 CC										
	T3 RC									-	
	T3 CM										



T3-NE Suburban Neighborhood Evolving

Policy Intent

Create and enhance suburban neighborhoods with the best qualities of classic suburban neighborhoods greater housing choice, improved connectivity, and more creative, innovative, and environmentally sensitive development techniques.

General Characteristics

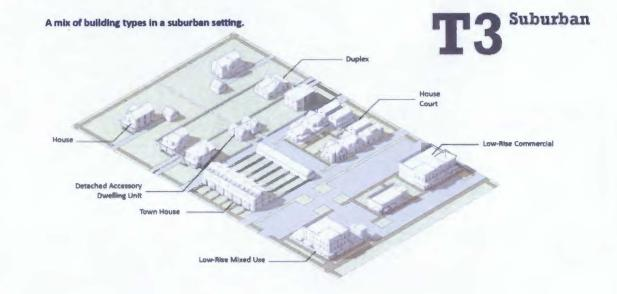
T3 Suburban Neighborhood Evolving (T3-NE) areas are undeveloped, underdeveloped, or suitable for substantial infill and redevelopment and are anticipated to be developed in suburban residential patterns, but at higher densities and with greater housing variety than classic suburban neighborhoods. Where transportation infrastructure is insufficient or not present, enhancements may be necessary to improve pedestrian, bicycle, and vehicular connectivity. T3-NE areas have the characteristics of the following:

- Moderate-density development patterns with residential and institutional land
- Moderate setbacks and spacing between buildings;
- Lots generally accessed from local streets, but may have alley access;
- Consistent use of lighting
- · Consistent use of both formal and informal landscaping;
- Moderate to high levels of connectivity with street networks, sidewalks, bikeways, and mass transit;
- Developed with creative thinking in environmentally sensitive building and site development techniques to balance the increased growth and density with its impact on area streams and rivers; and
- "Infill Areas" in T3-NE differ from those in T3 Suburban Neighborhood Maintenance (T3-NM). T3-NE areas are generally larger and places an emphasis on a more diverse housing mix and a higher level of connectivity



House Court

A low-role building type that describe a given of small destinated house extraged around a training story, specific part quested for a lighted propositional to the drover. First flegates and principly production extrained as the calculation of the drover. First flegates and principly production extrained are ordinated to and caseable the production of the control of the principle destinated and principle destinated and principle destinated to the principle destinated to the principle destinated for the





Townhouse

A low-rise building type that describes on attended structure consisting of two or more single-family dealing units placed dishely-rise. It outsplan the full frendage of its lat, ethinology most side youts. Vehicuta reaces to from the borring street or allay said a primary poderation whiteness for such soils insanted along the primary street frendage.



Milel Sina Sint

A four to certan story small@emily resolutestal building types which has ones or receivshared writine. The building occupion the full floorage of its last, electrosting receivtable parties except the inference of public pealestries measures from the rear of the last, or packing areas learned to the side of the fuelling, thirticular access is agenerally from an alliety or side stead, and a performly productrian entrances in leasafed along the privary street frontage of the building.



General Plan Consistency

SP SHEET NO

4

Development Standards

Minor modifications to the preliminary SP plan may be approved by the Planning Commission or its designee based upon final architectural, engineering or site design and actual site conditions. All modifications shall be consistent with the principles and further the objectives of the approved plan. Modifications shall not be permitted, except through an ordinance approved by Metro Council that increase the permitted density or floor area, add uses not otherwise permitted, eliminate specific conditions or requirements contained in the plan as adopted through this enacting ordinance, or add vehicular access points not currently present or approved.

The required fire flow shall be determined by the Metro/Nashville fire marshal's office prior to the issuance of a building permit.

Approval of any specific plan does not exempt any parcel shown on the plan or any development within the SP from compliance with all provisions of the Metro Zoning Code with respect to floodplain, steep slopes, unstable soils. sinkholes, rock outcroppings, streams, springs and critical

Any excavation, fill or disturbance of the existing ground must be done in accordance with stormwater management ordinance 78-840 and approved by the Metro Department of Water Services.

Individual water and sewer service lines are required for the detached units

The developer of this project shall comply with the requirements of the SP adopted tree ordinance 2008-328 (Metro Code Chapter 17.24)

All surface parking areas must meet the 'parking area screening and landscaping' requirements specified in the Metro Zoning Code.

According to FEMA's current flood maps (47037C0378H dated 04/05/2017), as well as Metro's GIS information, there is no 100-year floodplain within the SP boundary.

According to the NRCS Soils Map, the soils on the property are TuC (Talbott-Urban land complex, 3 to 12 percent slopes). These soils are not "problem soils" as noted in section 17.28.050 of the Metro Zoning Code.

There are no known existing wetlands within the SP boundary.

Signage shall meet Metro design standards.

All development with the boundaries of this plan will be designed based on the requirements of the Americans with Disabilities Act and the Fair Housing Act.

The requirements of the Metro Fire Marshal's Office for emergency vehicle access and adequate water supply for fire protection must be met prior to the issuance of any building permits.

All proposed public utilities and services shall be

installed underground.

15. For any development standards, regulations and requirements not specifically shown on the SP plan and /or included as a condition of Commission or Council approval. the property shall be subject to the standards, regulations and requirements of the RM20-A zoning district as of the date of the applicable request or application.

16. The final count and details of this plan shall be governed by the appropriate regulations at the time of final SP application.

Metro Water Services shall be provided sufficient and unencumbered access in order to maintain and repair utilities in this site.

Size driveway culverts per the design criteria set forth by the Metro Stormwater Management Manual (minimum driveway culvert in Metro ROW is 15' CMP). Ownership for units may be divided by a Horizontal

Property Regime. Min. Lot size is 7500 s.f.

20 HOA to contract solid waste and recycling pickup with a private hauler.

21. Landscape: The development of this project shall comply with and exceed the requirements of metro zoning code 17.24 tree protection and replacement and with chapter 26. 17.40, article x. Tree protection and replacement procedures. comply with the design regulations established by the Landscape Ordinance Plan to be submitted with final SP submittal

22. Courtyards: Refer to site plan for typical courtyard widths. 5' perimeter and 4' internal sidewalks to be provided with final alignment to accommodate existing tree

23. The final site plan/building permit site plan shall depict the required public sidewalks, any required grass strip or frontage zone and the location of all existing and proposed vertical obstructions within the required sidewalk and grass strip or frontage zone. Prior to the issuance of use and occupancy permits, existing vertical obstructions shall be relocated outside of the required sidewalk. Vertical obstructions are only permitted within the required grass strip or frontage zone.

24. Fire department access roads shall comply with the current adopted fire code. Buildings greater than 30' in height shall meet aerial apparatus access requirements. Any building/unit that is unable to meet the aerial apparatus access requirements shall be limited to a maximum of 30' in

Required fire flow shall be determined using IFC Appendix B and any local amendment, based on gross square footage of each structure.

The developer's final construction drawings shall Department of Public Works, in effect at the time of the approval of the preliminary development plan or final development plan or building permit, as applicable. Final design may vary based on field conditions.

Specific Plan Development Summary

Gross Acreage (per deed of record) 6.06 Acres Net Acreage (post ROW dedication) 5.62 Acres Multifamily (RM20-A) Proposed Use

Surrounding Zoning CL & R6 Total Density 19.97 units per acre (121 units/6.06 acres)

Required Parking 252 **Proposed Parking** 253 Floor Area Ratio 0.70 Impervious Surface Ratio 0.63 **Total Number of Units** 121

House Court 6 Units = Detached houses

54 Units = (34) 2 bedroom & (20) 3 bedroom Low-Rise Townhomes Mid-Rise Flats 61 Units = (61) 2 bedroom

Total Building Floor Area 183,600 SF House Court 14 400 SE 96,000 SF Low-Rise Townhomes Mid-Rise Flats 73,200 SF

Architectural Standards

- Building facades fronting a street or common open space shall provide a minimum of one principal entrance (doorway) and a minimum of 15% glazing.
- Windows shall be vertically oriented at a ratio of 1.5:1 or greater, except for dormers.
- EIFS, Vinyl siding and Untreated wood shall be prohibited.
- Porches shall provide a minimum of six feet of depth.
- A raised foundation of 18" 36" is required for all residential structures. 5.
- Units B-54, B-1 and A-6 shall include facade treatments that wrap the corners to address the common open space & Goins Road.

State Plan NAD83 R-47 B-28 B-27 B-9 B-8 B-45 B-29 B-10 B-26 B-48 B-7 B-30 B-25 B-11 B-49 B-6 B-31 B-12 B-43 B-24 B-50 B-5 B-42 B-32 B-23 B-13 B-51 B-41 B-33 B-22 B-14 B-4 B-3 10, 10, 10, 10, 10, 10, 10, 10, C-1 B-53 B-2 2 8 8 8 1 0 5 8 7 9 5 B-54 B-1 8 8 8 8 8 8 8 8 8 8 8 8 8 ecocamon a a concensor GOINS ROAD (40' R.O.W. existing)



1711 Hayes Street ashville, TN 37203 clintelliattsurvey com (615) 490-3236





Master Plan

SP SHEET NO.





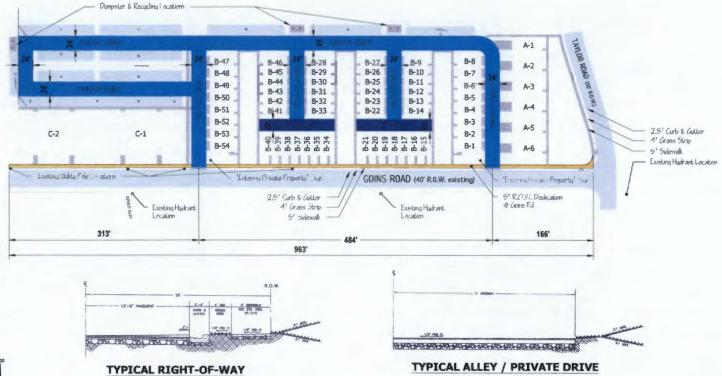
Public Works Note:

The developer's final construction drawings shall comply with the design regulations established by the Department of Public Works, in effect at the time of the approval of the preliminary development plan or final development plan or building permit, as applicable. Final design may vary based on field conditions.

All construction within the ROW shall comply with M.P.W. standards & specifications.









1711 Hayes Street (615) 490-3236

Goins Road & Taylor Road

Vehicular Circulation 6















17% TOTAL GREEN SPACE 37% TOTAL VEGATATIVE AREA



Open Space, Landscape & Stormwater





Bulk Standards

Minimum Unit Width: 20'

Minimum Distance Between Detached Buildings: 6' Minimum Raised Foundation: 18-36" is required


Maximum Height: 2 stories in 35' as defined by zoning code

Parking

Total Units: 6

Parking Required: 12 spaces (2 per unit)
Parking Proposed: 12 spaces (2 per unit)
Parking Location: Garage and/or Driveway
Parking Access: Private Drive access only











1711 Hayes Street Nashville, TN 37203 clintelliottsurvey.com

House Court

8









1711 Hayes Street







Parking

Required Parking:

34 Two bedroom (2 per unit) = 68 spaces

20 Three bedroom (2.5 per unit) = 50 spaces

Total: = 118 spaces

Parking Proposed: 118 spaces

Parking Location: 74 Garage and 44 surface

Parking Access: Private Drive Access Only

Bulk Standards

Unit Types:

34 Two bedroom

16' x 40'

20 Three bedroom

20' x 40'

Total Units:

54

Max Height:

3 stories & 35 feet measured to the

highest point of the roof.

SP SHEET NO.

Low-Rise Townhouses

Parking

Unit Types:

Two bedroom

Total Units:

Max Height:

Bulk Standards

"C-1" 3 stories and 45'

"C-2" 4 stories and 60'

Required Parking:

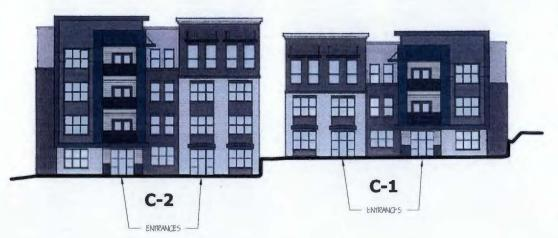
61 Two bedroom (2 per unit)


Parking Proposed: 123 spaces Parking Location: Surface












MAXWELL STATION

SPECIFIC PLAN ZONING DISTRICT



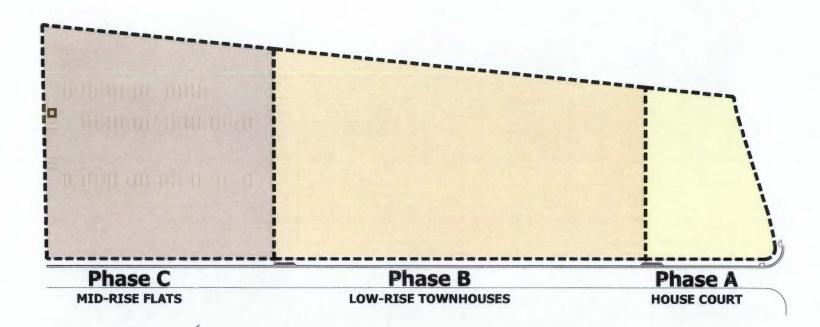





1711 Hayes Street Nashville, TN 37203

Mid-Rise Flats









PHASING

THIS PLAN ILLUSTRATES THE LIKELY PHASING OF THE DEVELOPMENT. IT IS ANTICIPATED THAT THE DEVELOPMENT WILL BE BUILT IN THREE PHASES.



1711 Hayes Street Nashville, TN 37203 clintelliottsurvay.com (615) 490-3236



