

## METROPOLITAN GOVERNMENT OF NASHVILLE AND DAVIDSON COUNTY

Metro Office Building 800 President Ronald Reagan Way P.O. Box 196300 Nashville, TN 37219-6300

June 7, 2023

To: Ronald Colter Metropolitan Government of Nashville

Re: 7166 HIGHWAY 100 LAND DONATION

Planning Commission Mandatory Referral 2023M-009PR-001 Council District #34 Angie Henderson, Council Member

On behalf of the Metropolitan Planning Commission, the following item, referred to the Commission as required by the Metro Charter, has been recommended for *approval* to the Metropolitan Council:

An ordinance approving and authorizing the Director of Public Property Administration, to accept a donation of real property consisting of approximately .53 acres located at 7166 Highway 100 (Parcel No. 14300001800), to increase park land for Edwin Warner Park (Proposal No. 2023M-009PR-001).

The relevant Metro agencies (Metro Parks, Metro Public Works, Metro Water Services, Metro Emergency Communications, the Nashville Electric Service, Metro Finance – Public Property and the Metro Historical Commission) have reviewed the proposal and concur in the recommendation for approval. This request must be approved by the Metro Council to become effective. A sketch showing the location of the request is attached to this letter.

Conditions that apply to this approval: none

This recommendation for approval is given as set forth in the Metropolitan Planning Commission Rules and Procedures. If you have any questions about this matter, please contact Delilah Rhodes at delilah.rhodes@nashville.gov or 615-862-7208.

Sincerely.

Lisa Milligan

Land Development Manager Metro Planning Department

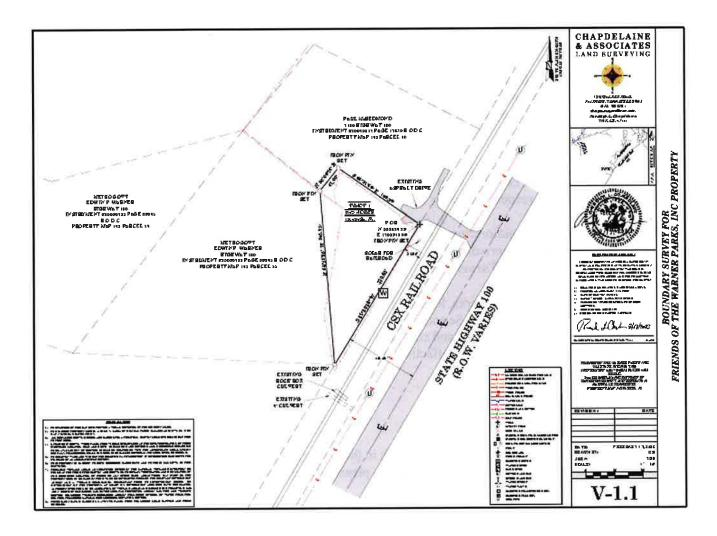
cc: Metro Clerk

Re: 7166 HIGHWAY 100 LAND DONATION

Planning Commission Mandatory Referral # 2023M-009PR-001

Council District #34 Angie Henderson, Council Member

An ordinance approving and authorizing the Director of Public Property Administration, to accept a donation of real property consisting of approximately .53 acres located at 7166 Highway 100 (Parcel No. 14300001800), to increase park land for Edwin Warner Park (Proposal No. 2023M-009PR-001).



#### METROPOLITAN BOARD OF PARKS AND RECREATION

#### MINUTES OF BOARD MEETING FEBRUARY 7, 2023

A meeting of the Board of Parks and Recreation of the Metropolitan Government of Nashville and Davidson County, Tennessee was held on Tuesday, February 7, 2023, at 12:00 pm in the Centennial Park Boardroom, 2565 Park Plaza, Nashville, TN. Board members present were: Dr. Michelle Steele, Ms. Christiane Buggs, Mr. Pete DeLay, Mr. Jeff Haynes, and Mr. Crews Johnston. Mr. George Anderson and Ms. Susannah Scott-Barnes were not in attendance.

The meeting was called to order by Dr. Michelle Steele.

#### MINUTES OF MEETING HELD JANUARY 10, 2023, APPROVED

Upon motion of Mr. DeLay and seconded by Mr. Johnston the Board approved the minutes of the board meeting held January 10, 2023, as presented.

- V. METRO COUNCIL REFERRALS
- VI. OLD BUSINESS

#### 01-23-05

## BOARD ACCEPTS A DONATION FROM THE FRIENDS OF WARNER PARKS OF A 7.81 ACRE OF LAND LOCATED AT 7156 HIGHWAY 100, PARCEL #14300001500, INTENDED AS AN ADDITION TO EDWIN WARNER PARK.

Upon motion of Mr. DeLay, seconded by Mr. Johnston, and discussion, The Friends of Warner Parks donation of a 7.81-acre parcel of land located at 7156 Highway 100, Parcel #14300001500, as an addition to Edwin Warner Park, was accepted.

#### 01-23-06

# BOARD ACCEPTS A DONATION FROM THE FRIENDS OF WARNER PARKS OF A 0.53 ACRE OF LAND LOCATED AT 7166 HIGHWAY 100, PARCEL #14300001800, INTENDED AS AN ADDITION TO EDWIN WARNER PARK.

Upon motion of Mr. DeLay, seconded by Mr. Johnston, and discussion, The Friends of Warner Parks donation of a 0.53-acre parcel of land located at 7166 Highway 100, Parcel #14300001800, as an addition to Edwin Warner Park, was accepted.

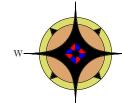
#### VII. CONSENT AGENDA

#### 02-23-01

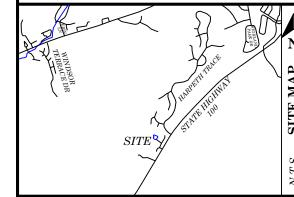
#### **BOARD APPROVES FEBRUARY 2023 CONSENT AGENDA**

Upon motion of Mr. Haynes, and seconded by Mr. DeLay, the February 2023 Consent Agenda was approved.

### **CHAPDELAINE** & ASSOCIATES LAND SURVEYING



7376 WALKER ROAD, FAIRVIEW, TENNESSEE 37062 (615) 799-8104 chap surveyors@msn.comRandolph L. Chapdelaine TN R.L.S. #1444



PROPERTY

OF



#### CERTIFICATE OF ACCURACY

I HEREBY CERTIFY THAT THIS IS A CATEGORY IV SURVEY AND THAT THIS MAP WAS DRAWN UNDER MY SUPERVISION. THIS SURVEY WAS DONE IN COMPLIANCE WITH CURRENT TENNESSEE MINIMUM STANDARDS OF PRACTICE, AND THE FOLLOWING INFORMATION WAS USED TO PERFORM THE SURVEY

- REAL TIME KINEMATIC & BASE SOKKIA GRX 3
- DATE OF SURVEY: 2/6/2023
- DATUM / EPOCH: NAD83 (2011) EPOCH PUBLISHED / FIXED CONTROL: TDOT CORS
- GEOID MODEL: GEOID 12B
- COMBINED GRID FACTOR: 0.99993260

RANDOLPH L. CHAPDELAINE, R.L.S. # 1444

FRIENDS OF THE WARNER PARKS. INC 7166 STATE HIGHWAY 100 TRUMENT #2017040915 PAGE S R.O.D.C.

34th COUNCILMANIC DISTRICT OF DAVIDSON COUNTY, METROPOLITAN NASHVILLE TENNESSEE PROPERTY MAP 143 PARCEL 18

REVISION #		DATE
DATE:	FEBRU	JARY 17, 2023
<b>DRAWN BY:</b>		GH
JOB#:		7425
SCALE:		1" = 40
0	40	80
<b>T</b> 7	<b>-</b>	<b>4</b>

### **DocuSign**

#### **Certificate Of Completion**

Envelope Id: 3164AA119D294AD7BBE6D410A7DDF0D7 Status: Completed

Subject: Complete with DocuSign: Legislative Tracking Form - 7166 Highway 100 Property Donation (N053993...

Source Envelope:

Document Pages: 6 Signatures: 4 Envelope Originator:

Certificate Pages: 15 Initials: 0 Ronald Colter

AutoNav: Enabled

Envelopeld Stamping: Enabled

Time Zone: (UTC-06:00) Central Time (US & Canada)

Ronald.colter@nashville.gov

IP Address: 170.190.198.190

**Record Tracking** 

Status: Original Holder: Ronald Colter Location: DocuSign

6/13/2023 12:03:42 PM Ronald.colter@nashville.gov

Security Appliance Status: Connected Pool: StateLocal

Storage Appliance Status: Connected Pool: Metropolitan Government of Nashville and Location: DocuSign

**Davidson County** 

Signer Events Signature Timestamp

Abraham Wescott abraham.wescott@nashville.gov

Security Level: Email, Account Authentication

(None)

Signature Adoption: Pre-selected Style Using IP Address: 170.190.198.185

Abralian Wescott

Electronic Record and Signature Disclosure:

Not Offered via DocuSign

monique.odom@nashville.gov

Monique Horton Odom

Monique Odom

Security Level: Email, Account Authentication

(None)

Monique Odom

Signature Adoption: Pre-selected Style Using IP Address: 170.190.198.68

**Electronic Record and Signature Disclosure:** 

ID: acd6a805-b770-4176-8f46-23520eb3299b

kelly flannery

Accepted: 6/14/2023 7:25:22 AM

kelly.flannery@nashville.gov

Security Level: Email, Account Authentication

(None)

Signature Adoption: Pre-selected Style Using IP Address: 170.190.198.100

**Electronic Record and Signature Disclosure:** 

Accepted: 6/14/2023 7:58:10 AM

ID: 875545a2-4d91-46ac-b5cf-14fb1cb8cf9c

Macy Amos

macy.amos@nashville.gov Security Level: Email, Account Authentication

(None)

Macy amos

kelly flannery

Signature Adoption: Pre-selected Style Using IP Address: 170.190.198.185

**Electronic Record and Signature Disclosure:** 

Sent: 6/13/2023 12:08:00 PM

Viewed: 6/13/2023 1:06:02 PM Signed: 6/13/2023 1:07:00 PM

730 2nd Ave. South 1st Floor

Nashville, TN 37219

Sent: 6/13/2023 1:07:02 PM Viewed: 6/14/2023 7:25:22 AM Signed: 6/14/2023 7:25:32 AM

Sent: 6/14/2023 7:25:34 AM Viewed: 6/14/2023 7:58:10 AM

Signed: 6/14/2023 7:58:19 AM

Sent: 6/14/2023 7:58:20 AM

Viewed: 6/15/2023 8:00:58 AM Signed: 6/15/2023 8:01:27 AM

Accepted: 6/15/2023 8:00:58 AM ID: 9ee13ceb-2864-452f-84cc-cdf5531d1453			
In Person Signer Events	Signature	Timestamp	
Editor Delivery Events	Status	Timestamp	
Agent Delivery Events	Status	Timestamp	
Intermediary Delivery Events	Status	Timestamp	
Certified Delivery Events	Status	Timestamp	
Carbon Copy Events	Status	Timestamp	
Witness Events	Signature	Timestamp	
Notary Events	Signature	Timestamp	
Envelope Summary Events	Status	Timestamps	
Envelope Sent Certified Delivered Signing Complete Completed	Hashed/Encrypted Security Checked Security Checked Security Checked	6/13/2023 12:08:01 PM 6/15/2023 8:00:58 AM 6/15/2023 8:01:27 AM 6/15/2023 8:01:27 AM	
Payment Events	Status	Timestamps	
Electronic Record and Signature Disclosure			

Timestamp

Signature

Signer Events